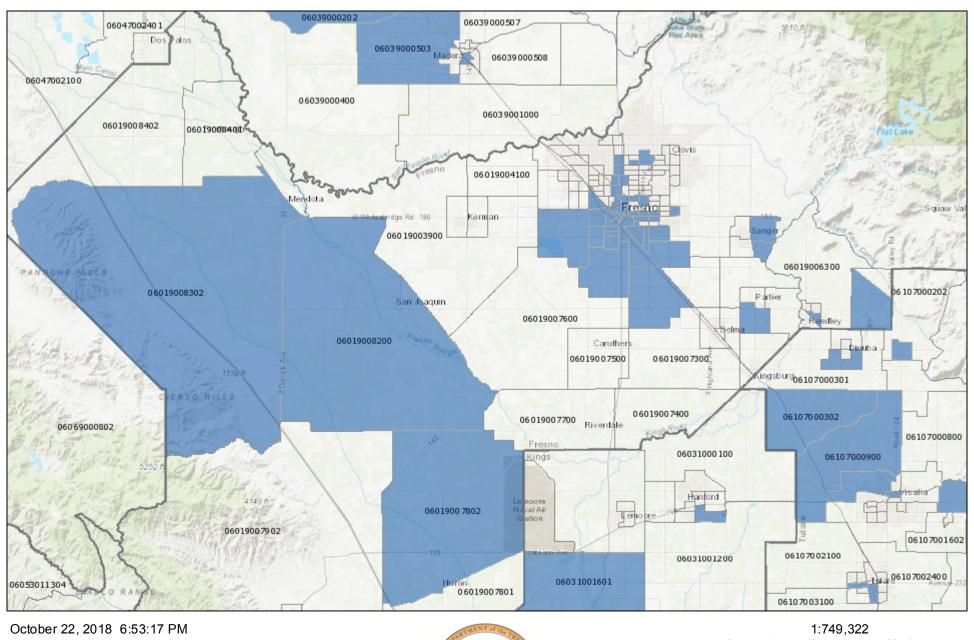
Fresno County Opportunity Zone Map

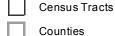


Designated Opportunity Zone Tracts




State Census Boundaries

Opportunity Zone Tracts







Sources: Esri, HERE, Garmin, Intermap, increment P Corp., GEBCO, USGS, FAO, NPS, NRCAN, GeoBase, IGN, Kadaster NL, Ordnance Survey, Esri